

Fort Ward Museum & Historic Site







#### Site Key



Retain playground in current location; provide accessible path



Relocate playground to area south of amphitheatre



Relocate playground to top of hill



Relocate playground to area south of area 5



Relocate playground to area west of the picnic shelter



#### City of Alexandria, Virginia

Management Plan Boundary Percent Slope (per ORAR guidelines)

Road or pavement

0% - 5% 5.000000001% - 8.3%

Drainage flowlines Park Feature

8.30000001% - 10% 10.00000001% - 80%

Contour 2'

\* According to the Access Board Outdoor Recreation Access Route (ORAR) Guidelines for Outdoor Developed Areas (Oct. 19, 2009): \*1016.7.1 Running Slope. The running slope of any segment of an outdoor recreation access route shall not be steeper than 1.10. Where the running slope of a segment of an outdoor recreation access route is steeper than 1.20, the maximum length of the segments shall be in accordance with Table 1016.7.1, and a resting interval complying with 1016.8 shall be provided at each end of the segment.\*

Slope intervals shown on this map correspond with the slope guidelines for Outdoor Recreation Access Routes indicated above Slopes steeper than 1.20 (5%) but not steeper than 1.12 (8.3%) can have a maximum segment length of 50 feet. Slopes steeper than 1.12 (3.3%) but not steeper than 1.10 (10%) can have a maximum segment length of 30 feet. Slopes greater than 1.10 (10%) are too steep for outdoor recreation access routes.



#### Site Key



Retain playground in current location; build accessible path



Relocate playground to area south of amphitheatre



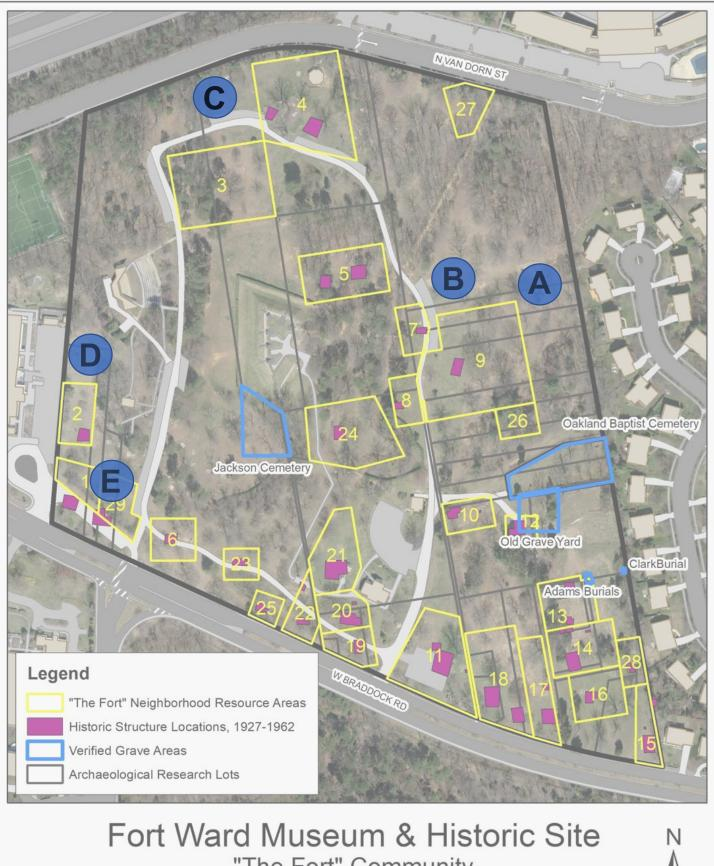
Relocate playground to top of hill



Relocate playground to area south of area 5



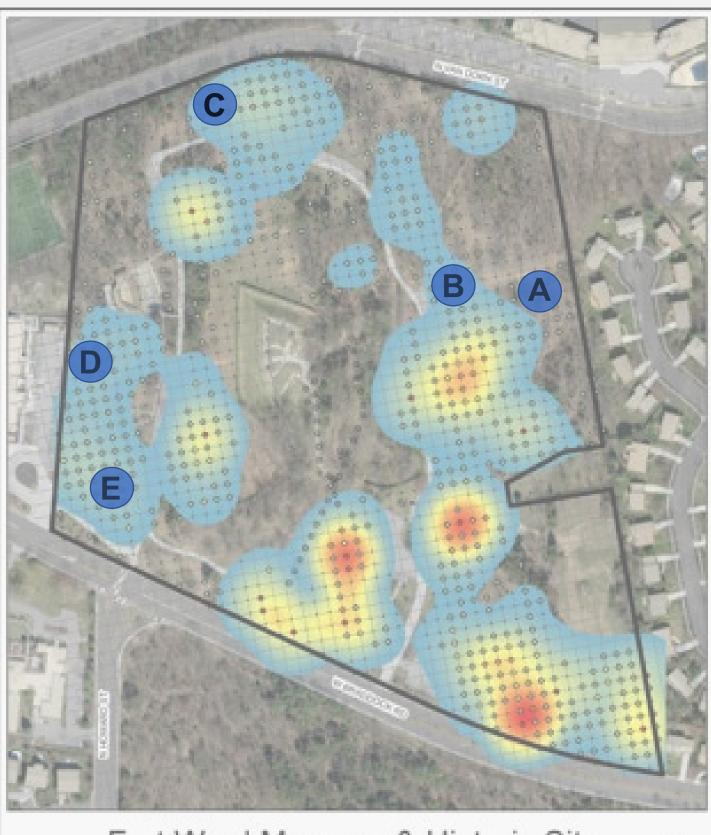
Relocate playground to the area west of the picnic shelter



"The Fort" Community



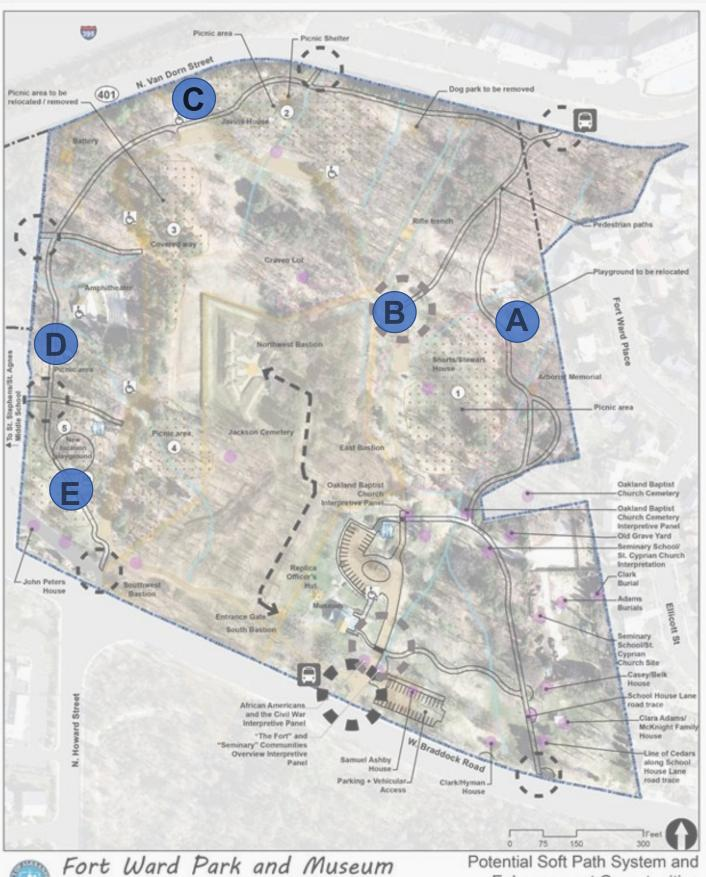




Fort Ward Museum & Historic Site Shovel Test Pit Survey Artifact Density

0 200 400 800 Fee





Area Management Plan

**Enhancement Opportunities**