

Fort Ward Park Playground Accessibility Community Meeting #3

Department of Recreation, Parks and Cultural Activities Office of Historic Alexandria June 22, 2022



Museum Area Management Plan

Planning and Implementation Goals for Park Enhancements

- Protect cultural resource areas
- Protect natural resources
- Limit ground disturbance
- Meet ADA requirements
- Coordinate and collaborate with archaeology during all project phases
- Community engagement





- Management Plan Strategy 1.3.2: Enhance's Park accessibility and meet ADA requirements
- Comply with American with Disabilities Act (ADA)
 mandates and 2010 ADA Standards for Accessible Design
- Resolve complaints received by the Office of Human Rights
- Prioritize park facilities that do not meet requirements:
 - -Vehicular parking areas
 - -Picnic shelter
 - -Playground





- Concerns about burials and impacts to cultural resources
- What options have been looked at previously?
- Have other areas of the park have been considered?
- What are other planned/future projects at Fort Ward?



Site Assessment Criteria

- Cultural Resources—Civil War
- Cultural Resources—African American Fort Community
- Natural Resources
- Existing Topography
- Existing Stormwater/Drainage
- Accessible Route
- Accessible Parking
- Grading
- Constructability
- Playground considerations
- Other amenities/uses



Site Assessment Criteria

Fort Ward Park Playground Accessibility Site Assessment Matrix

5/21/2022

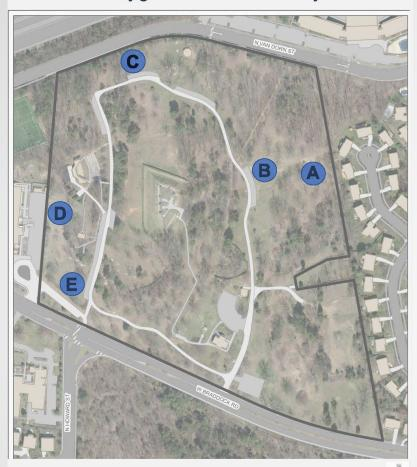
	Site A: Retain playground in current location; provide accessible path	uak-paraka angineung parakak ingno 🛘 Lakin 📞 🐷 kang sakang kalakatan 🖛 lilikin kang kang kalakat k	Site C: Relocate playground to area west of the picnic shelter	south of the amphitheatre	Site E: Relocate playground to area south of area 5 picnic area
Cultural ResourcesCivil War Resources	Civil War cultural resources at this location is low.	The rifle trench is within proximity. The playground will be visible from the loop road. A formal metal detecting survey of this area and archaeological survey testing and historical research indicate that the potential for significant Civil War cultural resources at this location is low.	This location is in proximity to the far east perimeter of a Civil War battery. The site is in the sound path of occasional historical artillery programs. The rifle trench is within proximity. The playground will be visible from the loop road. A formal metal detecting survey of this area, archaeological survey testing, and historical research indicate that the potential for significant Civil War cultural resources at this location is low.	Archaeological survey testing and historical research indicate that the potential for significant Civii War cultural resources at this location is low. The location is less visible from the loop road.	Archaeological survey testing and historical research indicate that the potential for significant Civil War cultural resources at this location is low. The location is visible from the loop road.
Cultural Resources—African American Fort Community	cultural resources related to The Fort community at this location is low.	Archaeological survey testing and historical research indicate that the potential for significant cultural resources related to The Fort community at this location is low.	This site is within a parcel owned by the Javins family between 1921 and 1934. The location of the Javins homestead was located approximately 100 ft. to the east.	This location is within the bounds of land owned by the James Jackson family from 1894-1925, and immediately north from a lot owned by the John Peters family from 1913 to 1960.	John Peters family from 1913 to 1960, and the Frank Lewis family from 1922-1935. The footprints of the Peters and Lewis homesteads no longer exist, having been destroyed by the bus loop road for the adjacent school in the 1960s.
Natural Resources	Mature trees surround the current playground site. Species include Red Oak, tulip tree, hickory, maple, persimmon, service berry, dogwood.	The top of hill has sparser trees that include a white oak, dogwood, black cherry, and hickory.	The grove of trees located to the west contains black gum, hickory, red oak, chestnut oak, and persimmon. Vegetation lines the north side of the park along Van Dorn Street.	A grove of trees is located to the east containing pine, willow oak, white oak, persimmon, and black cherry trees. Two kousa dogwood trees are located in the middle of the grass area. Several black cherry trees are located to the west and north.	A 28" cal. willow oak tree is located to the east. Strubs line the south side. Tree grove located north of area.
Existing Topography	Existing slopes are greater than 10%. Some areas are steeper, 22% slope. Elevational change from the parking lot to playground is approximately +/- 28 feet	Existing slopes range from 10 to 14 %.	Existing slopes are approximately 7.5 - 9.0%	Existing slopes range from 6.0 to 8.0 %	Existing slopes range from 6.0 to 8.0 %
Existing Stormwater/Drainage	A culvert/swale runs down the hill, north of the existing playground site. The 2-5 year old play equipment area conflicts with this swale. Another major drainage way is located east of the playground.	The culvert/swale that runs down the hill should be avoided when siting the playground footprint.	There are no major drainage structures or swales in the vicinity.	There are no major drainage structures or swales in the vicinity.	There are no major drainage structures or swales in the vicinity.
Accessible Route (must not exceed 8.33% in slope)	Requires significant grading to build a pathway that slopes between 1.0 - 8.3%. Grading will impact existing tree and drainage. Pathway could be 600+ feet in length based on study in 2015	Due to proximity to parking, a shorter accessible route would be needed.	Due to proximity to parking, a shorter accessible route would be needed.	Due to distance from parking, a longer accessible route would be needed. The route should connect to the restrooms.	Due to proximity to parking, a shorter accessible route would be needed.
Accessible Parking Grading	Existing parking is available. SIgnificant grading is required to provide an accessible route.	Existing parking is available. The slopes at the top of the hill, are less steep than the middle of the hill. Low retaining walls can create a terrace for the playground.	Existing parking is available. The slopes in this area are generally flatter. Grading of 1-4 feet would be anticipated to create a more level area for the play area.	Existing parking is farther away. Grading of 1-4 feet would be anticipated to create a more level area for the play areas.	Existing parking is available. Grading would be anticipated to create a more level area for the play area. The grade would be raised 3-4 feet with fill
Constructability	The existing parking lot may serve as staging area and construction entrance.	The existing parking lot may serve as staging area and construction entrance.	The existing parking lot may serve as staging area and construction entrance.	Construction access and staging would need to be considered due to the distance away from the loop road.	soils. The existing parking lot may serve as staging area and construction entrance.
Playground Footprint/considerations	receives good shade from the existing trees.	A new accessible playground could be built at the top of the hill, with a smaller footprint, while retaining a portion of the existing playground at the bottom of the hill.	The playground could incorporate nature play due to adjacency to the grove. Van Dorn Street is close by. There is fencing located along Van Dorn sidewalk. Adjacent open grass area.	The playground is located further back from	In proximity to West Braddock Road. Adjacent grass area to the west.
Other Amenities	Picnic areas are located at the top of hill. Restrooms are not too far away.	Existing water is available. Several picnic areas are located here.	Existing water is available. The picnic shelter is in close proximity. Restrooms are farther away compared to the other sites.	Restrooms, picnic areas and amphitheatre are in close proximity. St. Stephens/St. Agnes School is adjacent.	Close to St.Stephens/St.Agnes School. Water spigot is available.



Five Options for Consideration

- Site A: Retain playground in current location and provide accessible pathway
- Site B: Relocate playground to top of hill
- Site C: Relocate playground to area west of the picnic shelter
- Site D: Relocate playground to area south of the amphitheater
- Site E: Relocate playground south of picnic area 5

Fort Ward Park Playground Accessibility

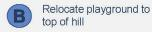


Site Key





Relocate playground to area south of amphitheatre





Relocate playground to area south of area 5

Relocate playground to area west of the picnic shelter

Fort Ward Park Playground Accessibility



Site Key



Retain playground in current location; build accessible path



Relocate playground to area south of amphitheatre



Relocate playground to top of hill



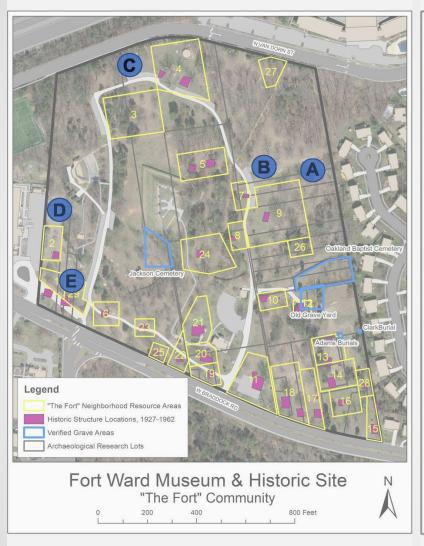
Relocate playground to area south of area 5



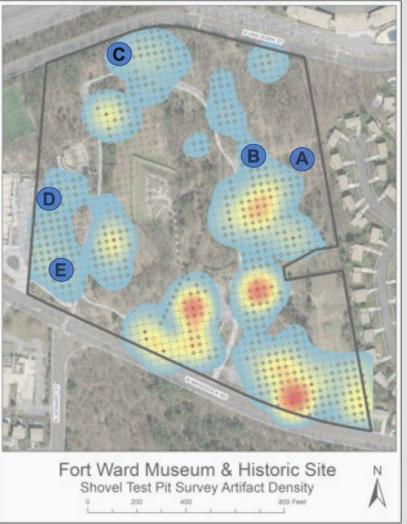
Relocate playground to the area west of the picnic shelter



Fort Ward Park Playground Accessibility



Fort Ward Park Playground Accessibility

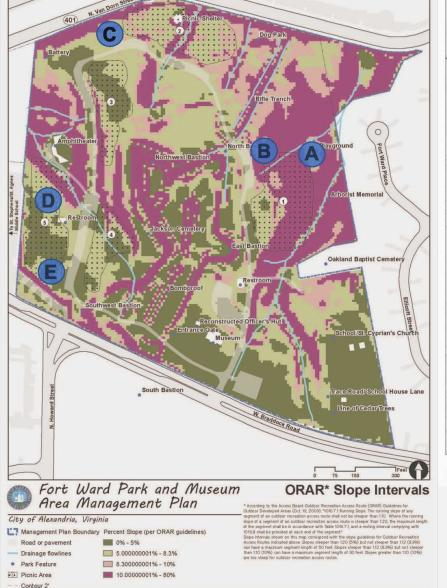


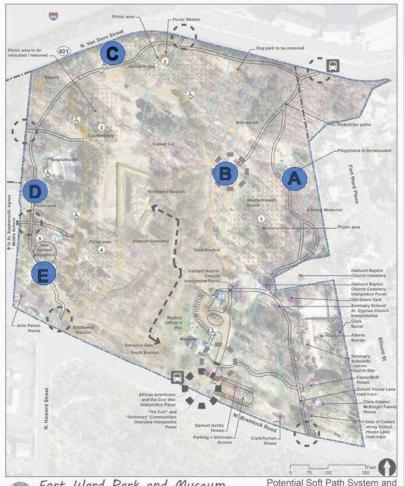


Fort Ward Park Playground Accessibility

Fort Ward Park Playground Accessibility







Fort Ward Park and Museum
Area Management Plan

Potential Soft Path System and Enhancement Opportunities




Site A: Retain Playground in Current Location and Provide Accessible Route





Site B: Relocate Playground to Top of Hill





Site C: Relocate Playground to Area West of the Picnic Shelter





Site D: Relocate Playground to Area South of the Amphitheatre





Site E: Relocate Playground to Area South of Picnic Area 5





Community Engagement

- January 22: Community Meeting Fort Ward Projects (virtual)
- May 21: Playground Community Meeting Site Walk
- June 22: Playground Community Meeting (virtual)
- October/November: Community Meeting Fort Ward Projects
- December/January: Begin Design Phase



Thank you!

Questions and Discussion

Department of Recreation, Parks and Cultural Activities

Division of Park Planning and Capital Projects

Project Manager: Judy Lo

judy.lo@alexandriava.gov

https://www.alexandriava.gov/parks/fort-ward-park-and-museum-areamanagement-plan

